











EAST SIDE COASTAL RESILIENCY CB3/CB6 JOINT WATERFRONT TASK FORCE January 31st, 2017

EAST SIDE COASTAL RESILIENCYCB3/CB6 JOINT WATERFRONT TASK FORCE January 31st, 2017

- 1. Project Status
- 2. Design Update
- 3. Next Steps



EAST SIDE COASTAL RESILIENCY CB3/CB6 JOINT WATERFRONT TASK FORCE January 31st, 2017

- 1. Project Status
- 2. Design Update
- 3. Next Steps



Project Goals

- Provide a reliable, integrated flood protection system.
- Minimize use of closure structures & deployables.
- Improve waterfront open spaces and access to them
- Respond quickly to the urgent need for increased flood protection and resiliency
- Achieve implementation milestones and project funding allocations as established by HUD

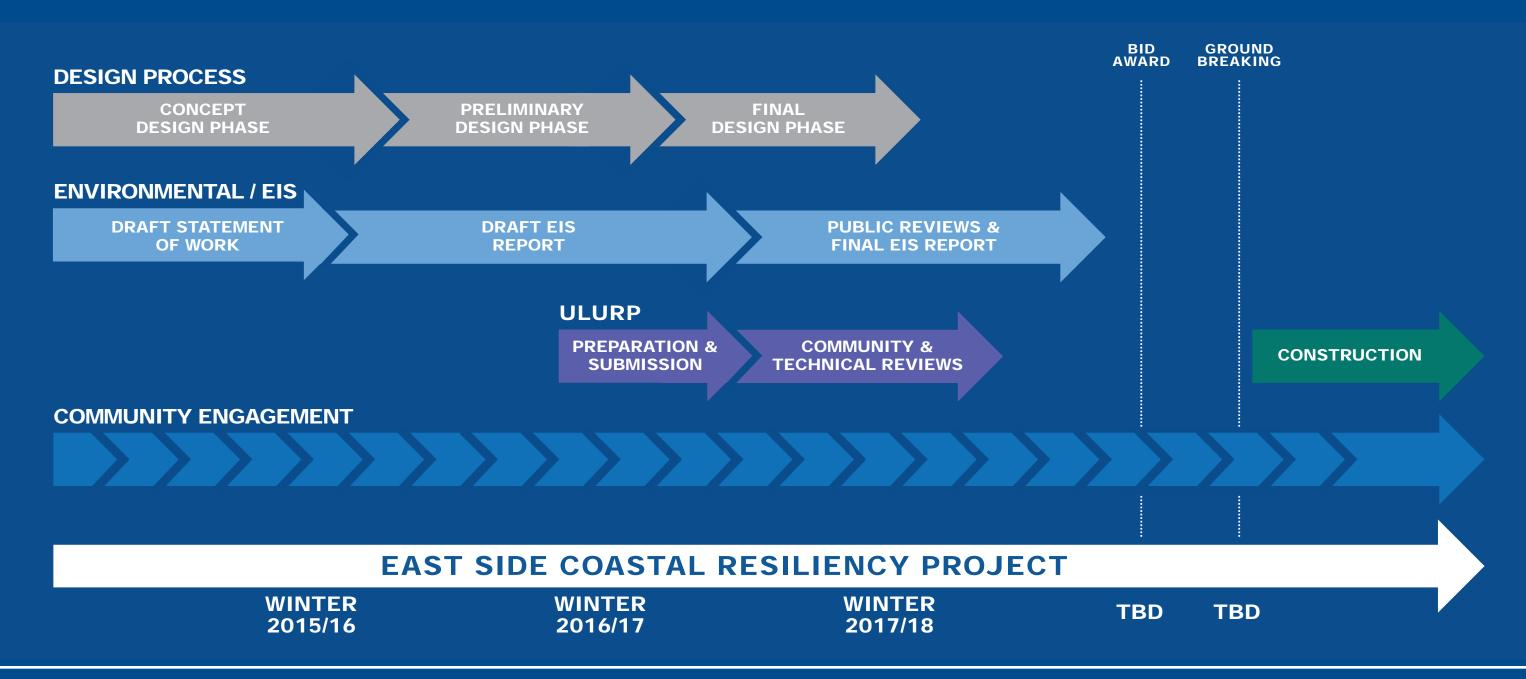


Project Approach: Designing Social Infrastructure



ESCR NEXT STEPS

Project Schedule



2016 Community Board Meetings

CB3/CB6 JOINT TASK FORCE

How is the project being developed in response to the new constraints?





MAY 23RD SEPTEMBER 20TH

CB6 PARKS

CB3 PARKS

How has the design of the parks been refined since the initial concept?





OCTOBER 4TH OCTOBER 13TH

2016 Public Workshops

INPUT SESSION

How will the flood protection integrate with the playgrounds?



NOVEMBER 14TH
Asser Levy Playground and
Murphy Brothers Playground

COMMUNITY ENGAGEMENT WORKSHOPS

How have the flood protection alignments and design been updated since last year?



NOVEMBER 28TH Project Area 2



DECEMBER 1ST
Project Area 1 South



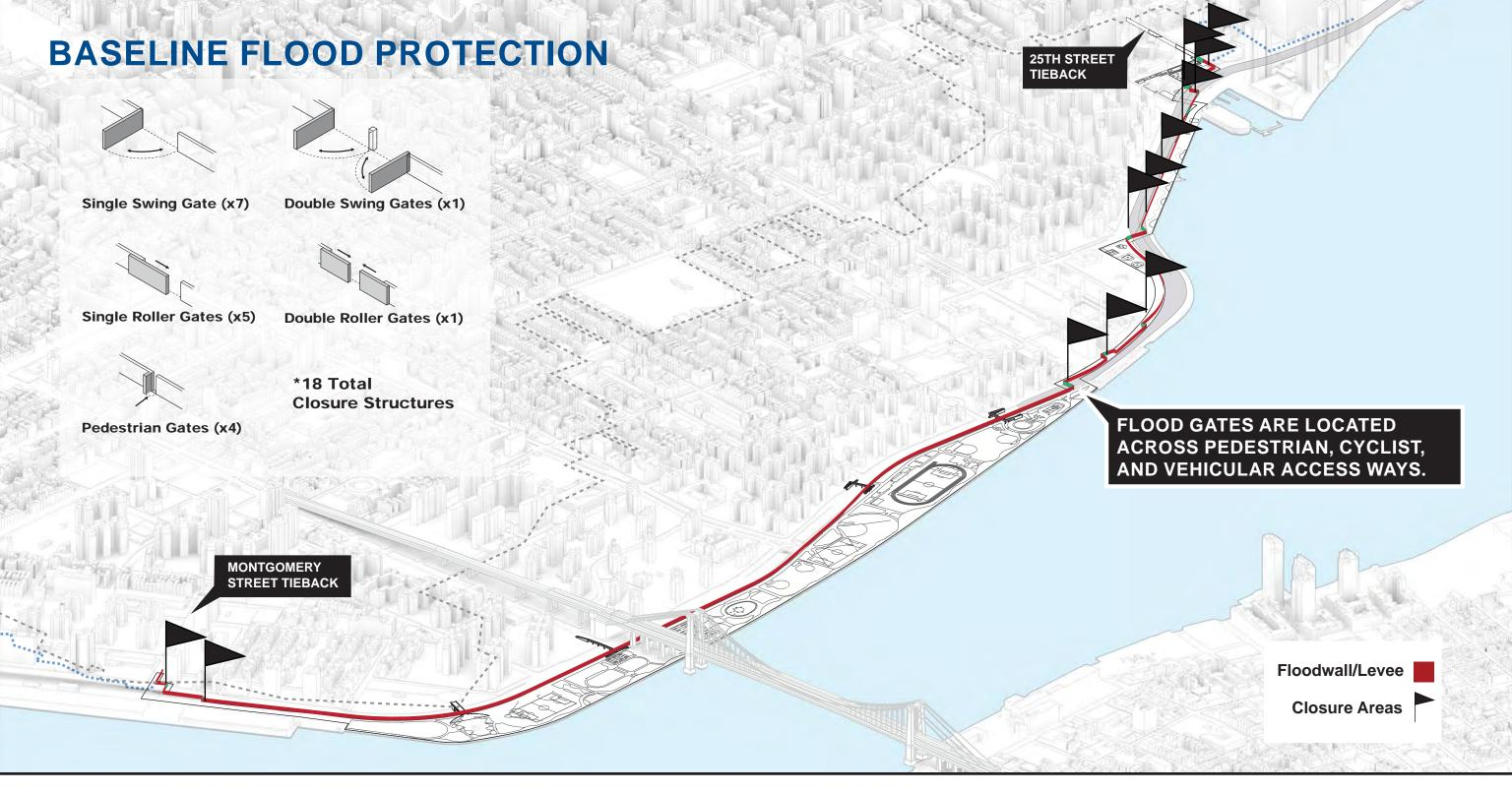
DECEMBER 7TH
Project Area 1 North

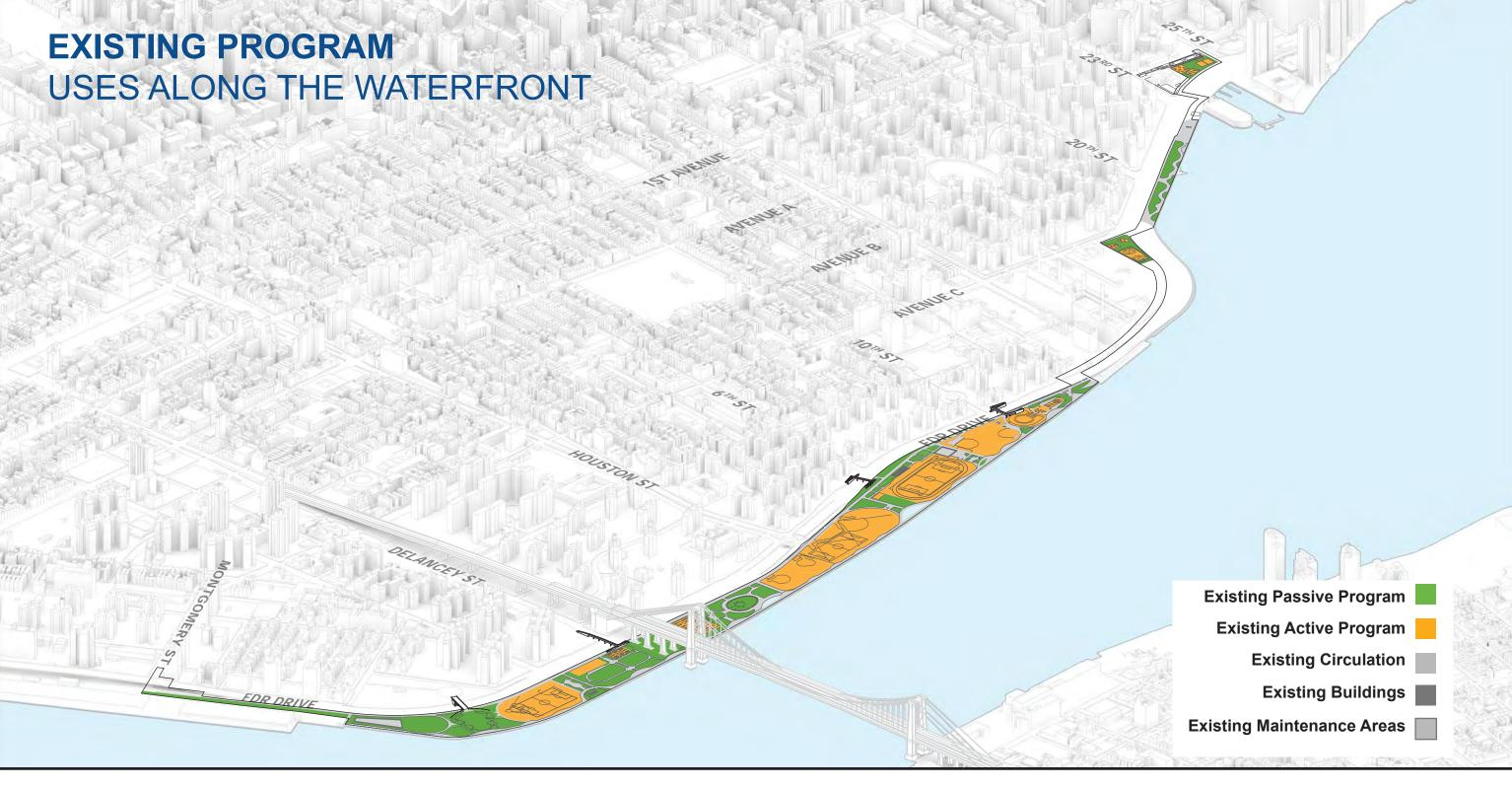


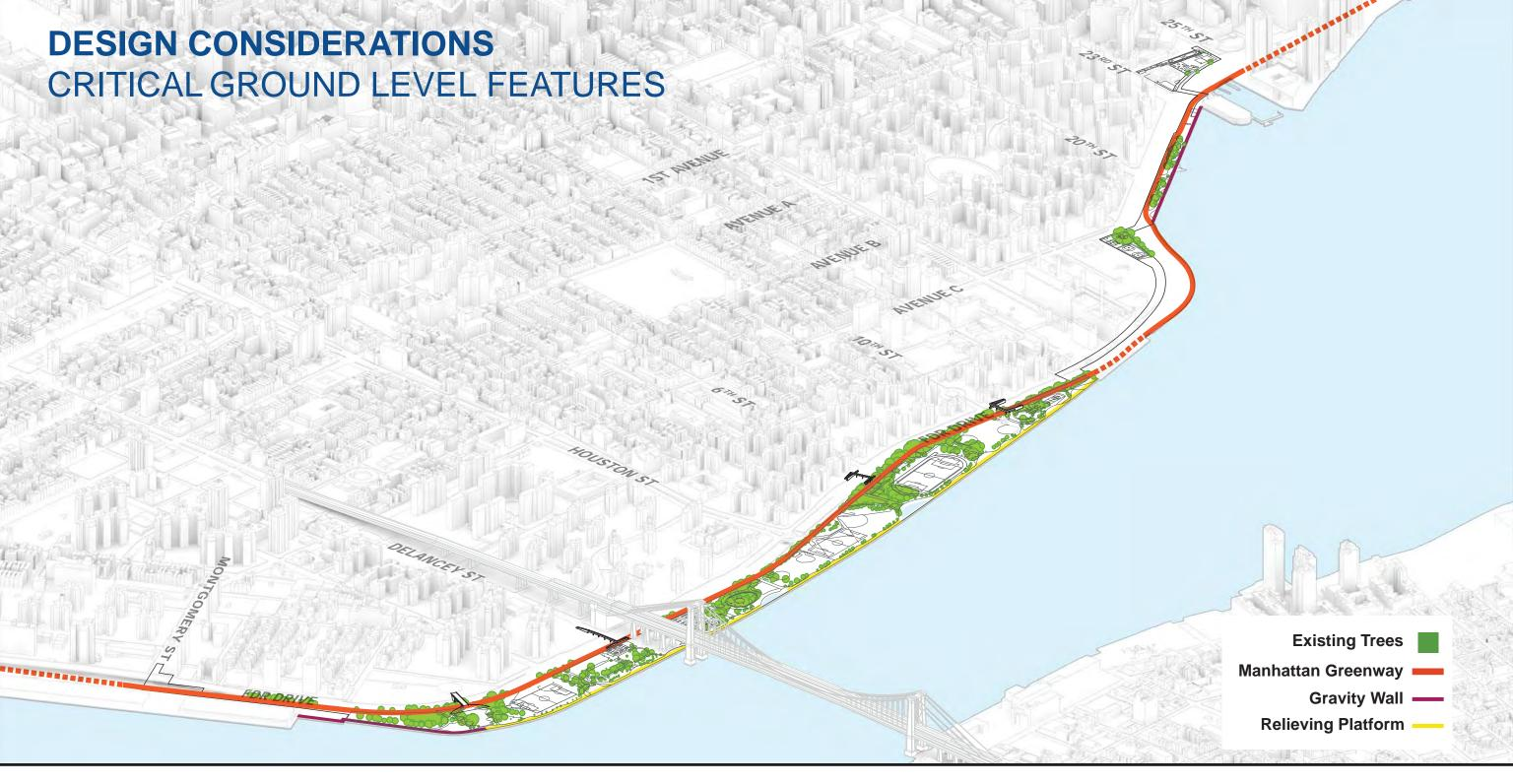
EAST SIDE COASTAL RESILIENCYCB3/CB6 JOINT WATERFRONT TASK FORCE January 31st, 2017

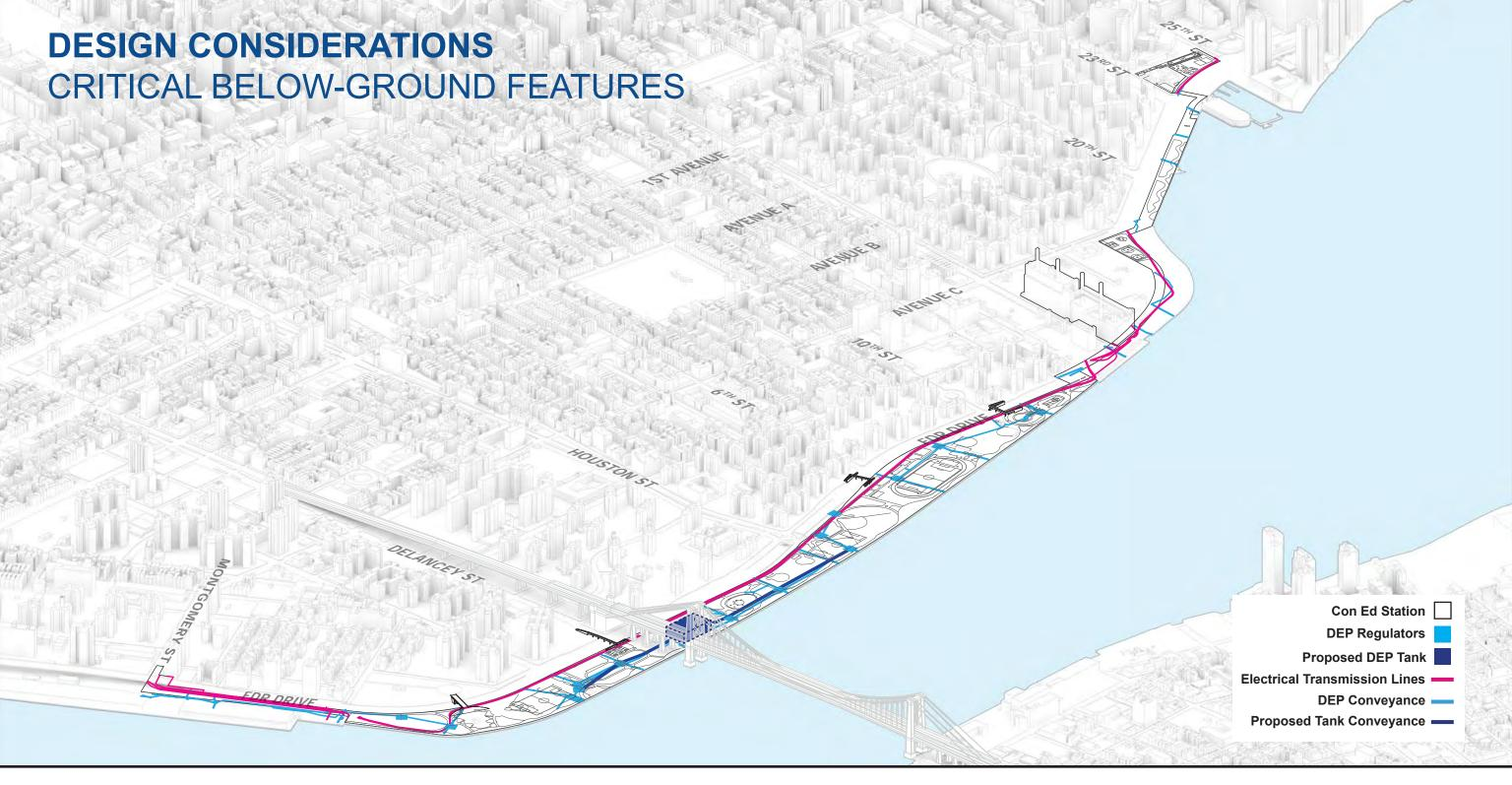
- 1. Project Status
- 2. Design Update
- 3. Next Steps

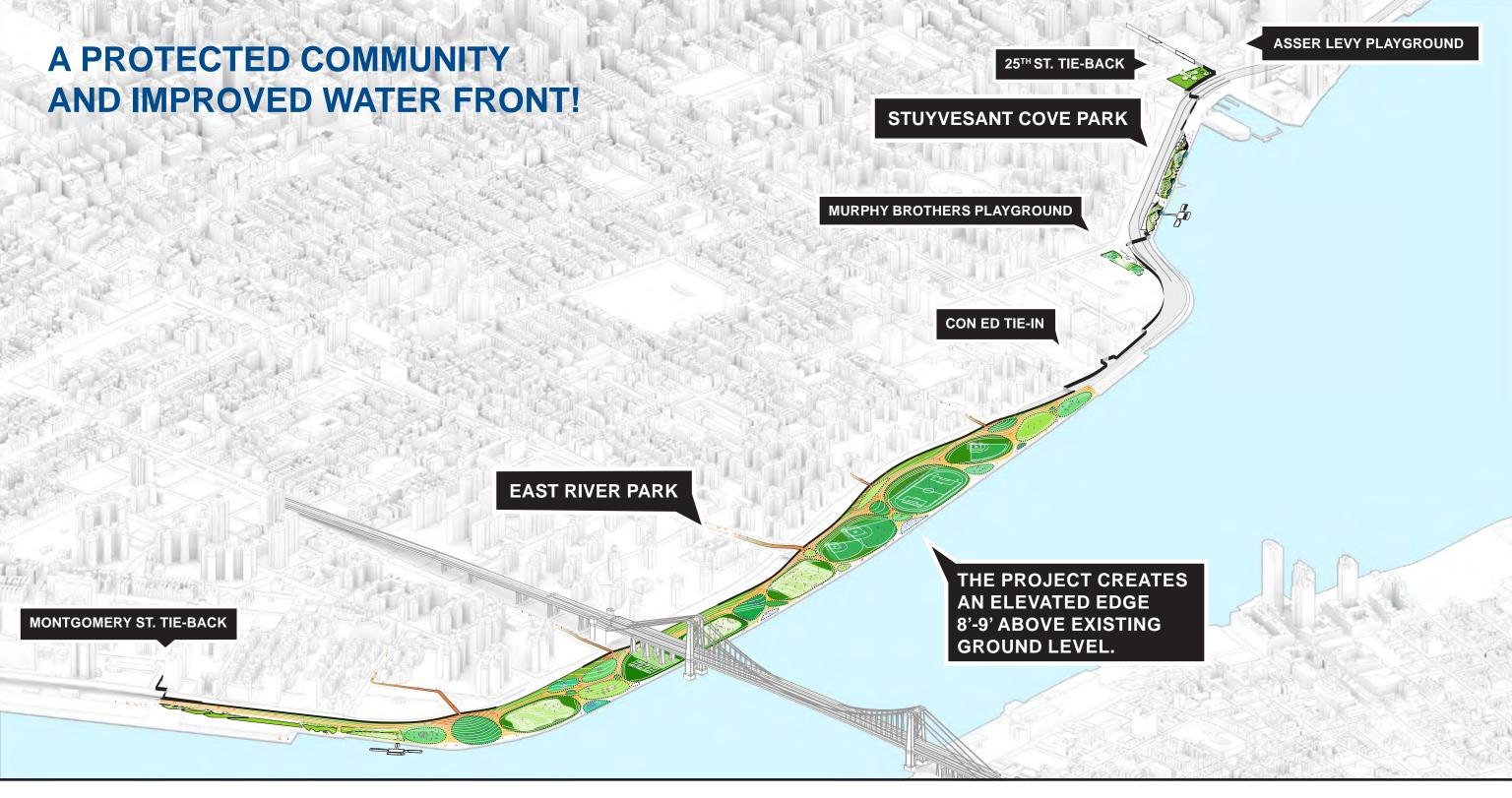


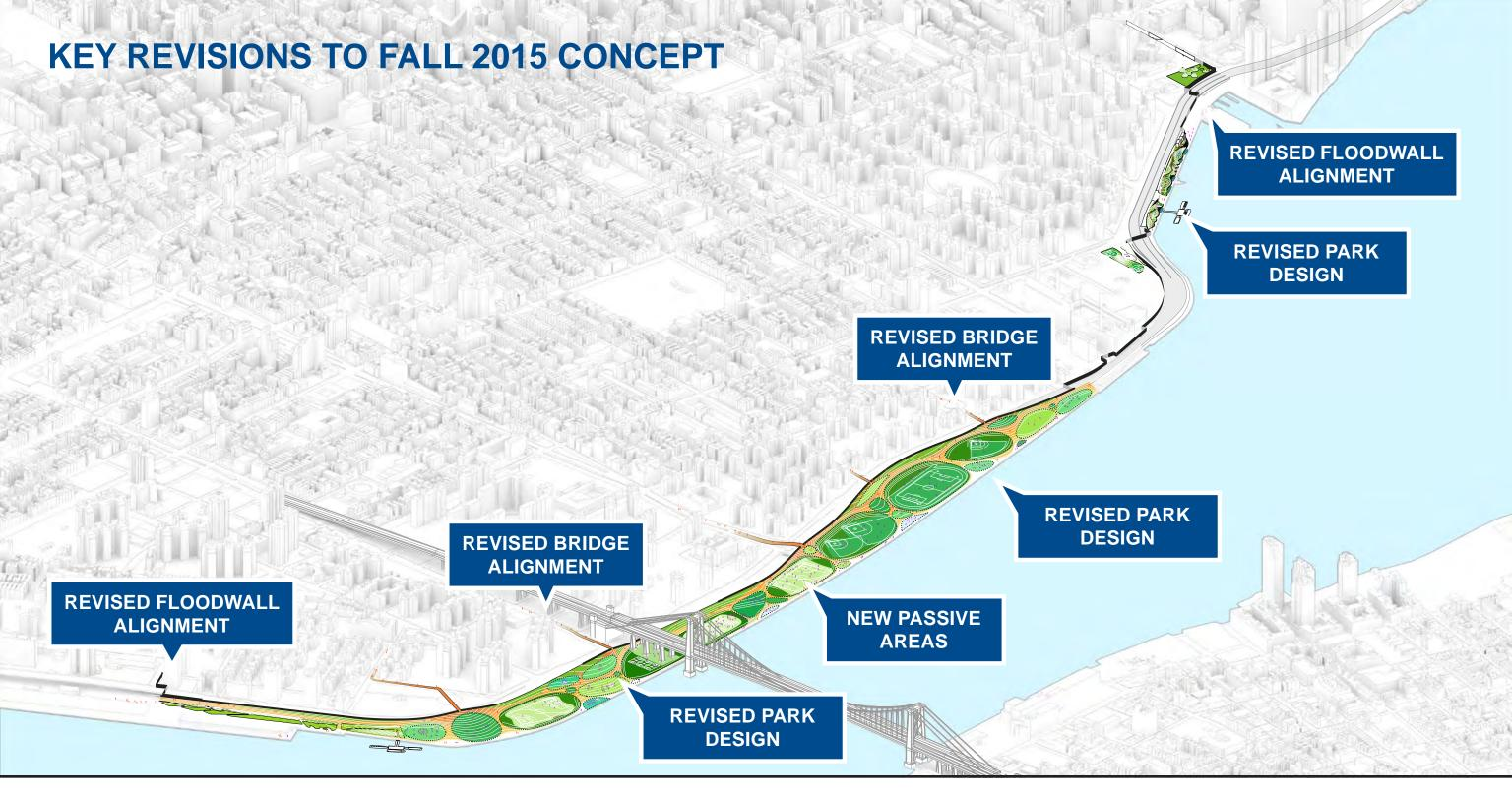


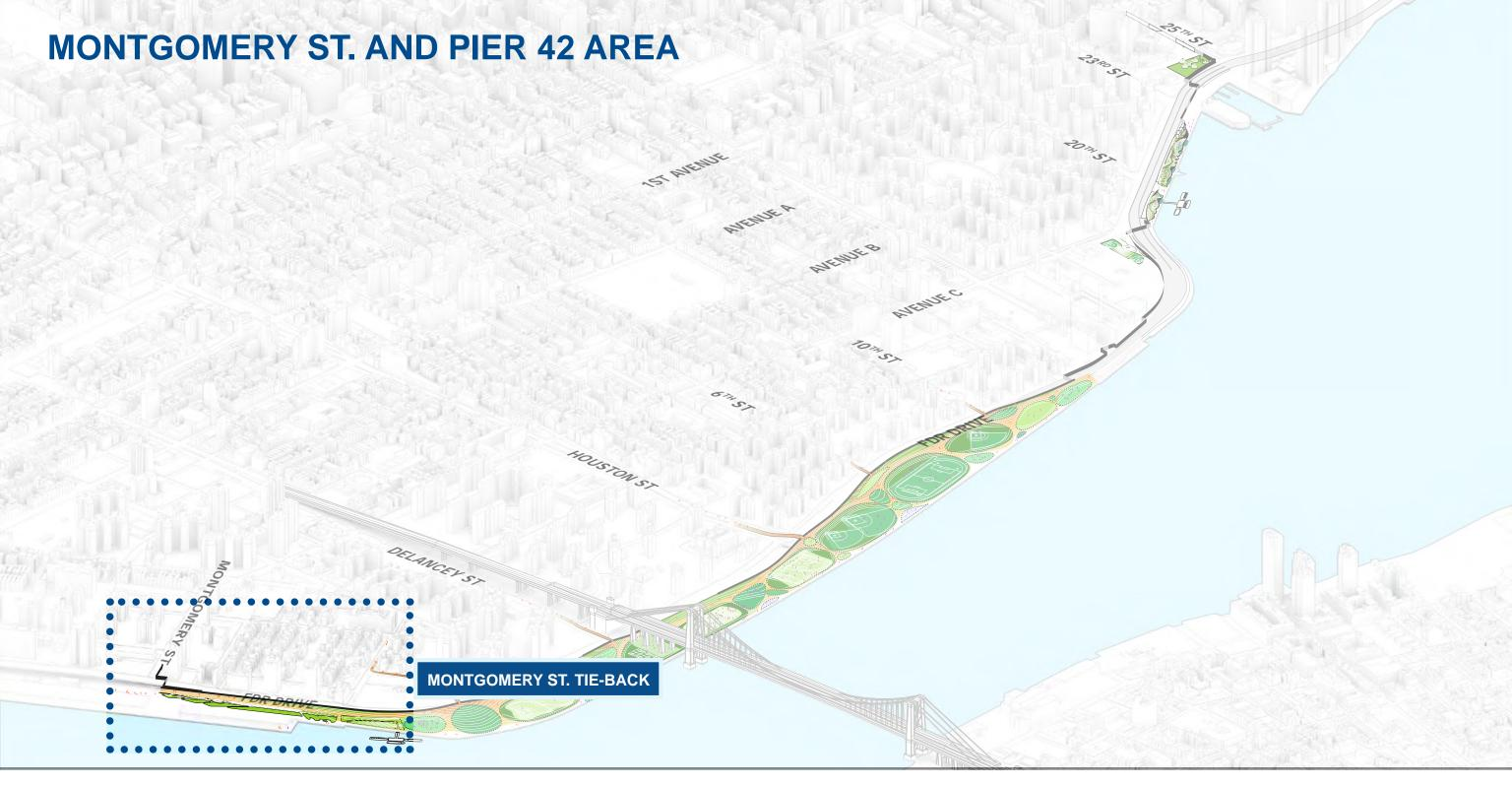


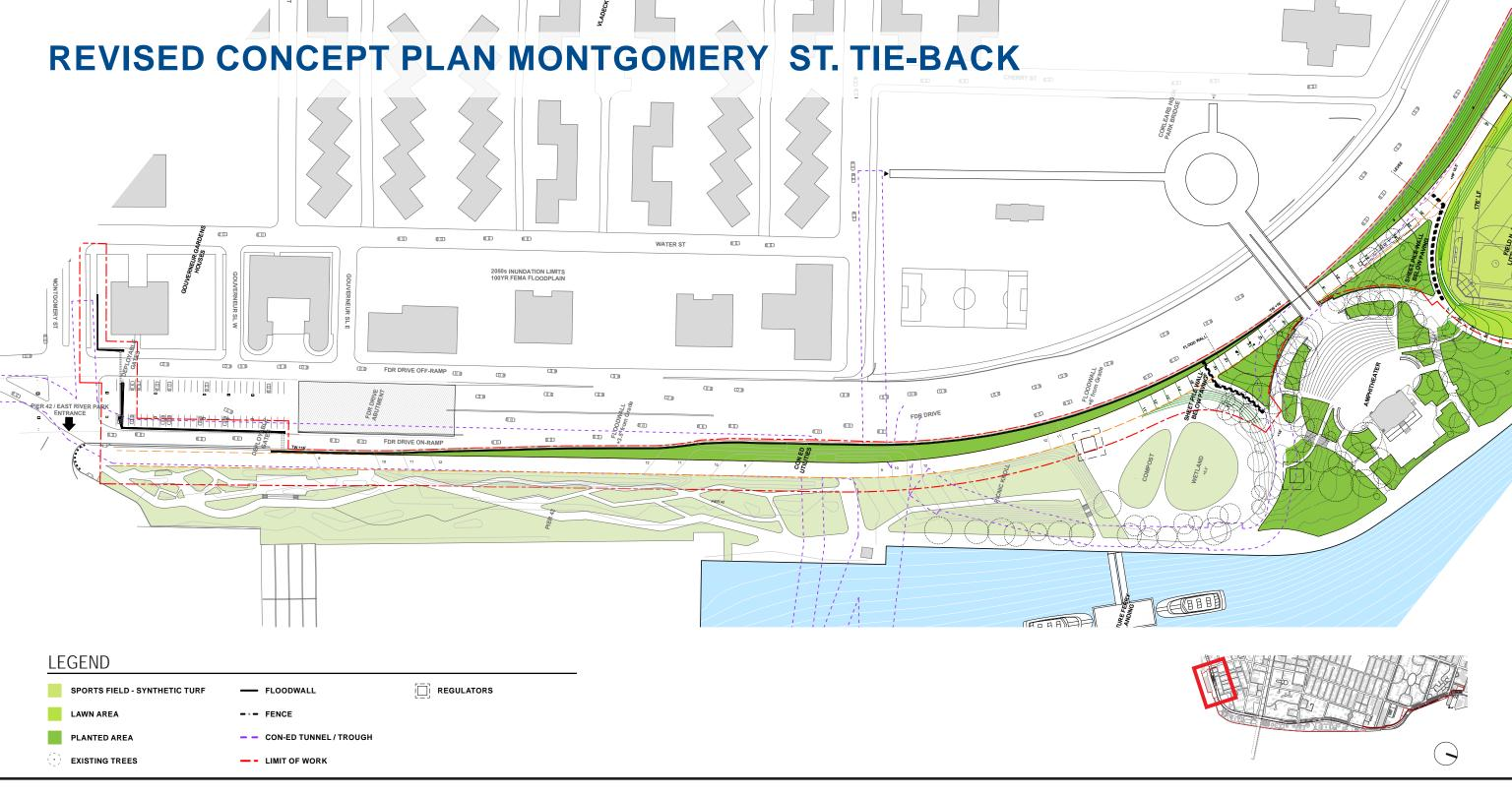






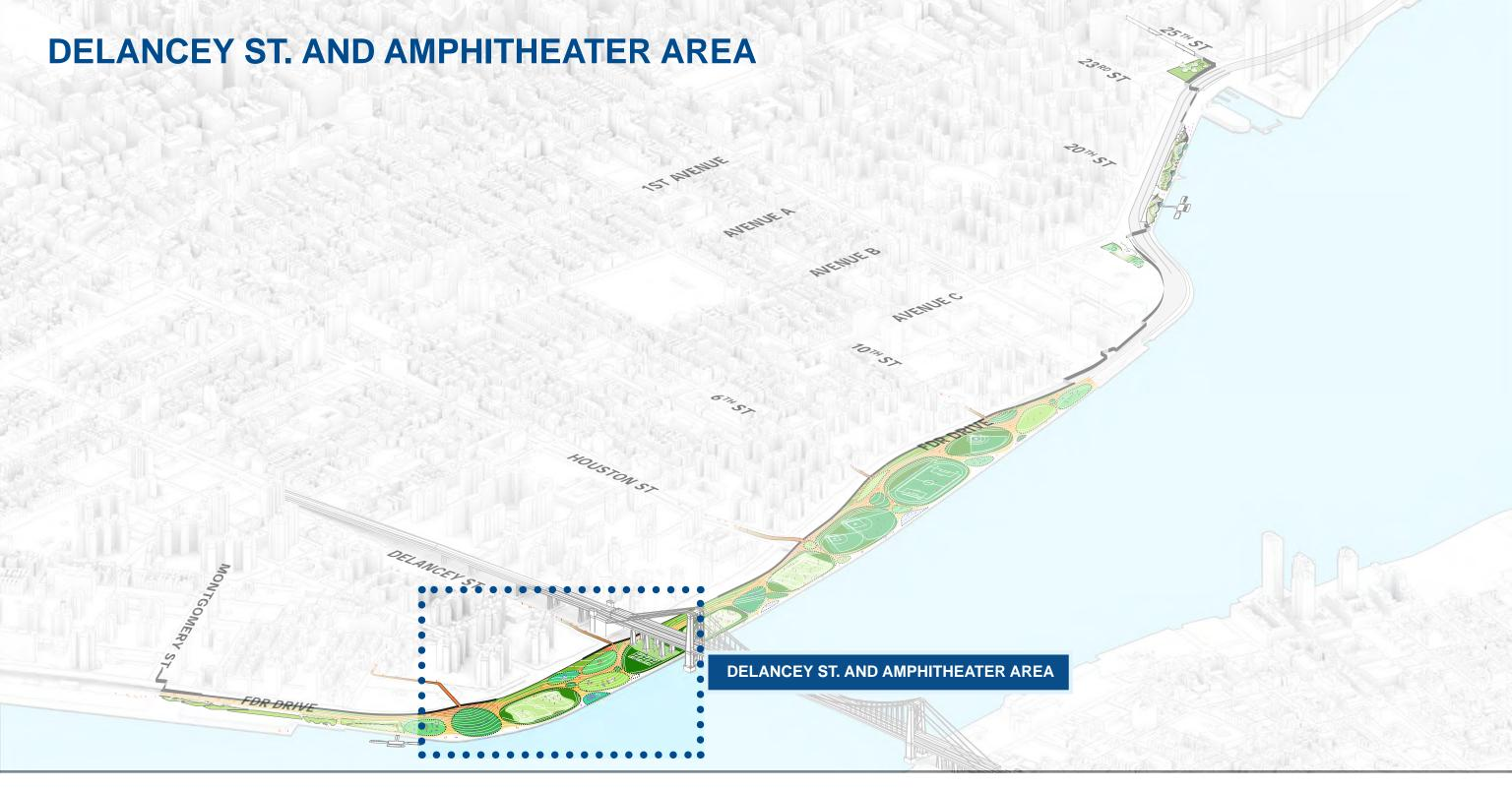


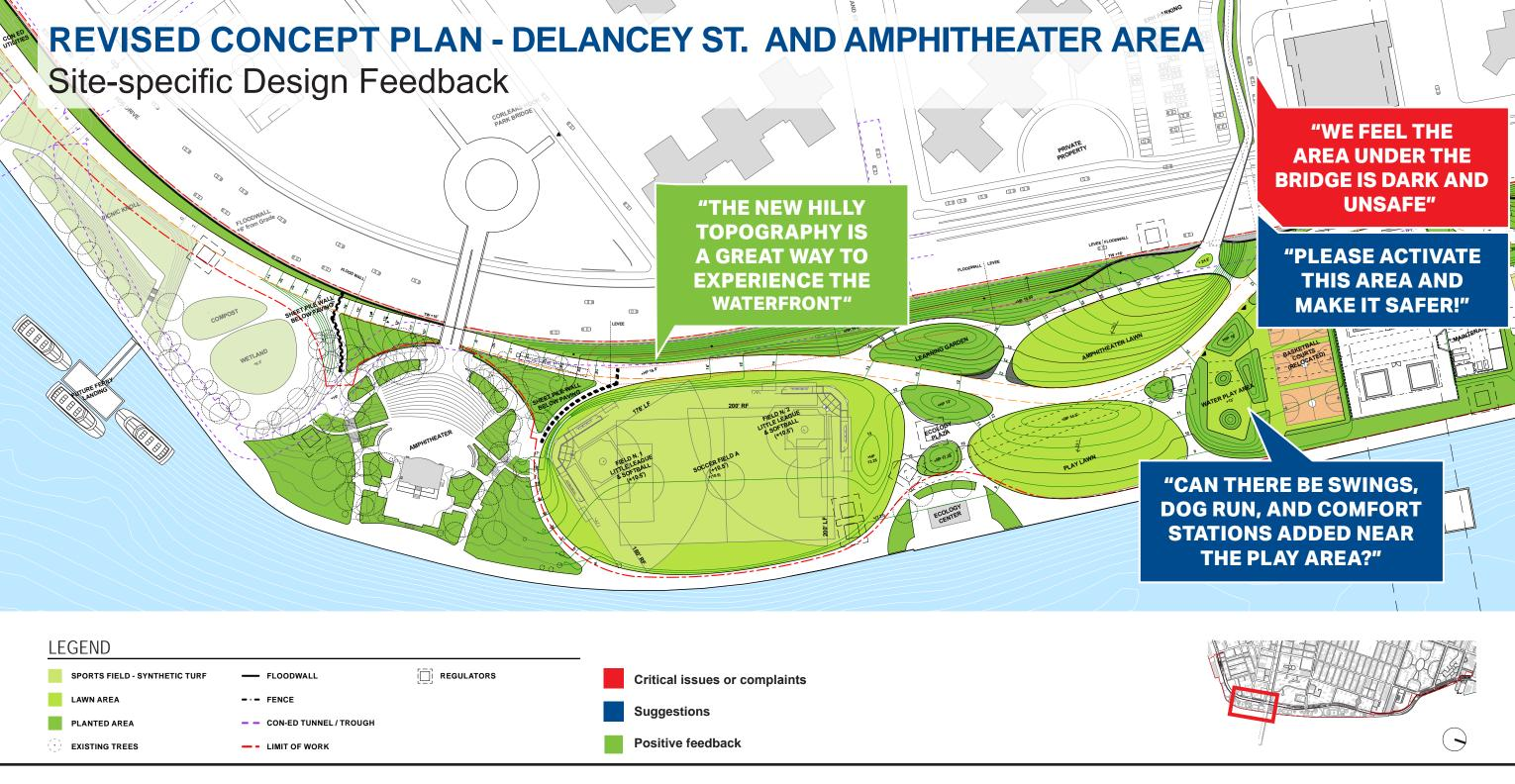


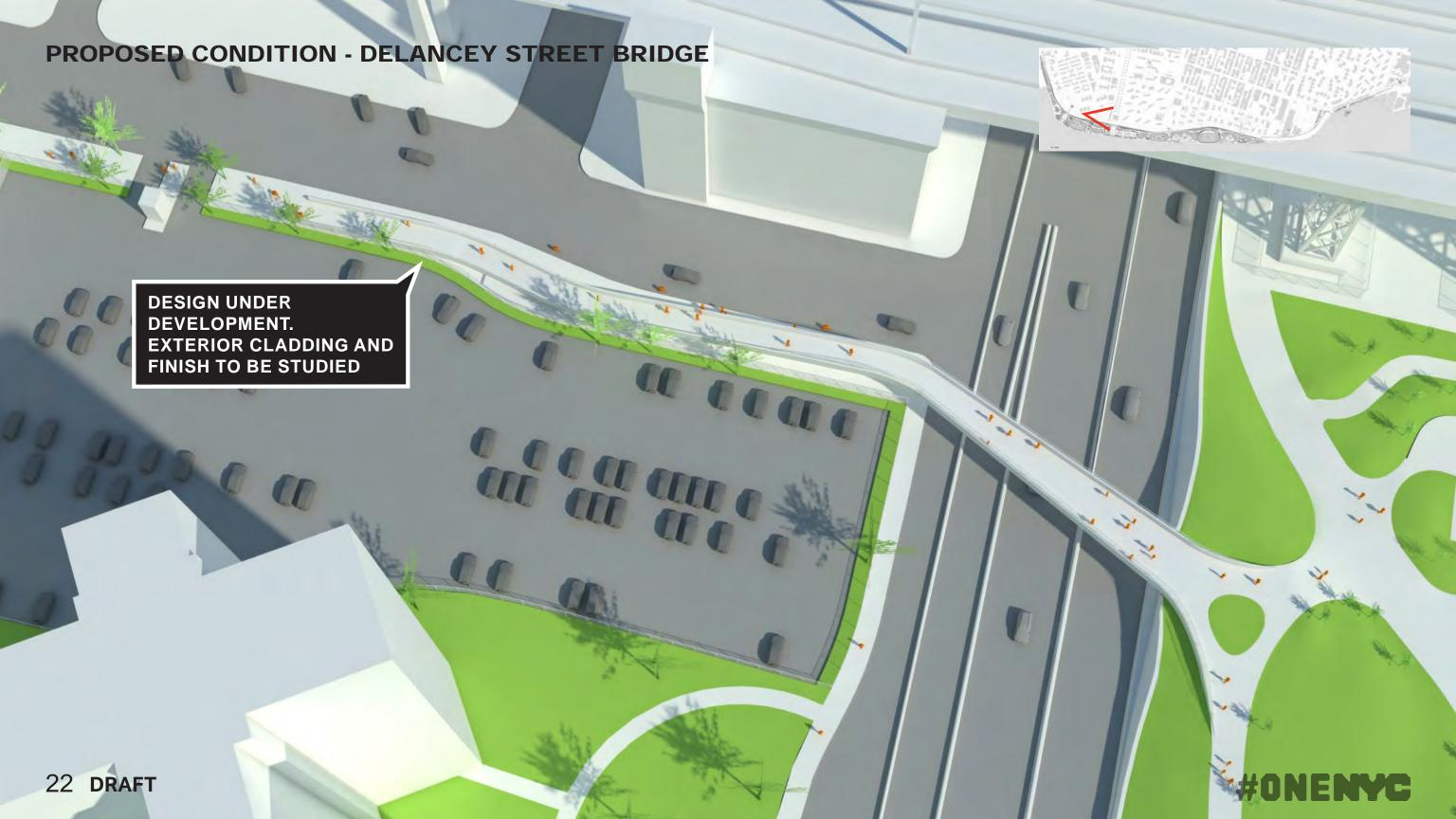


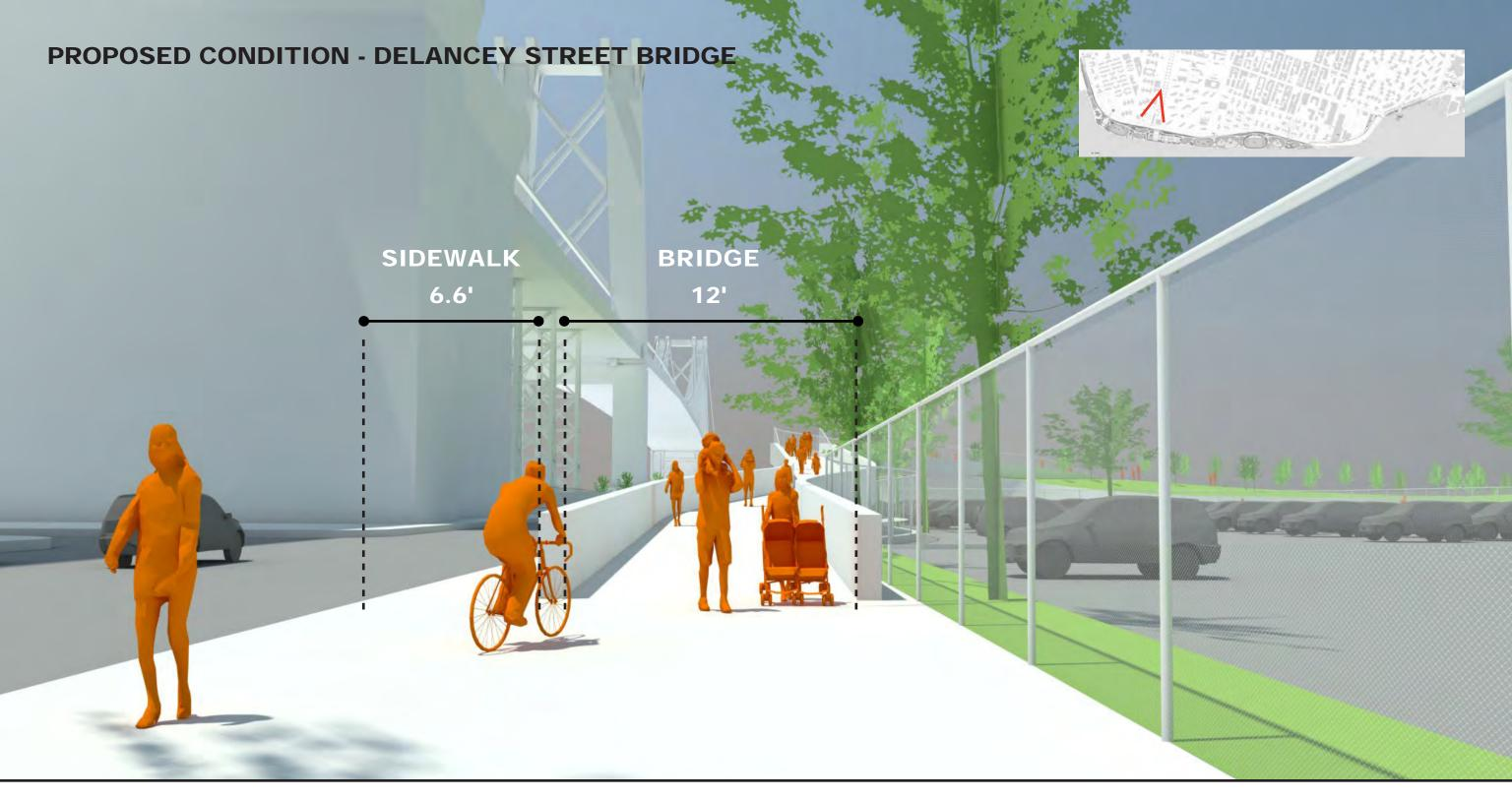










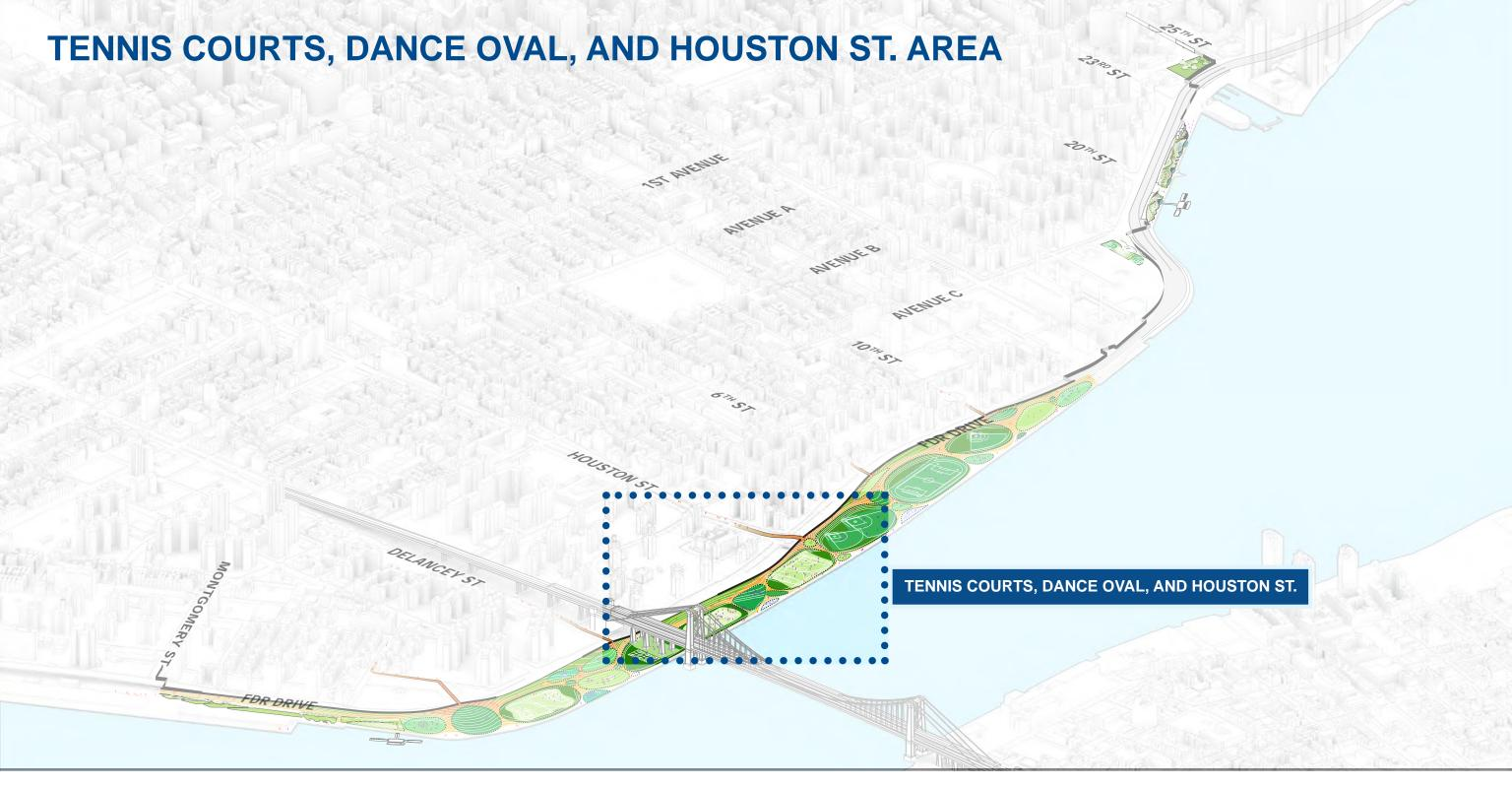


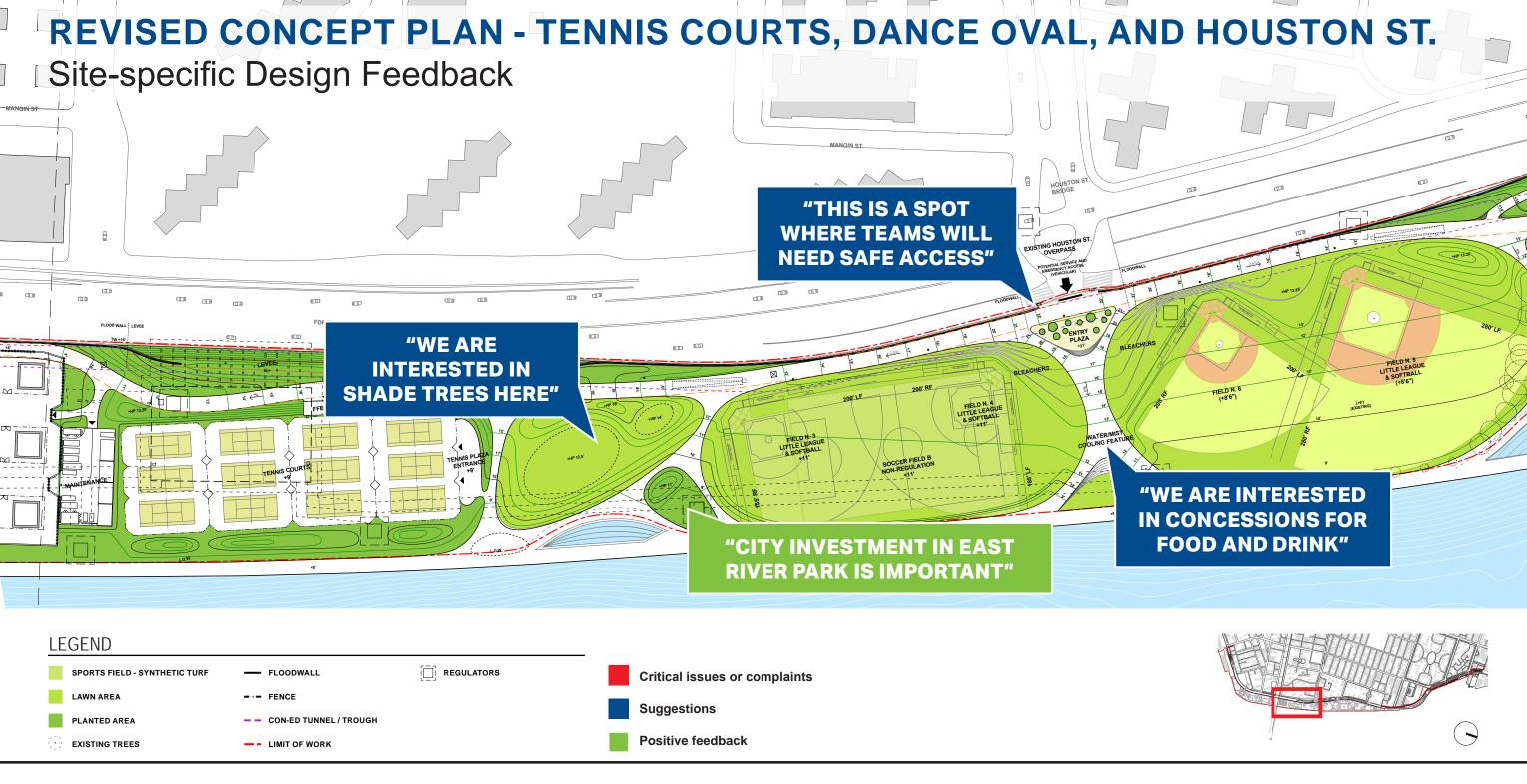




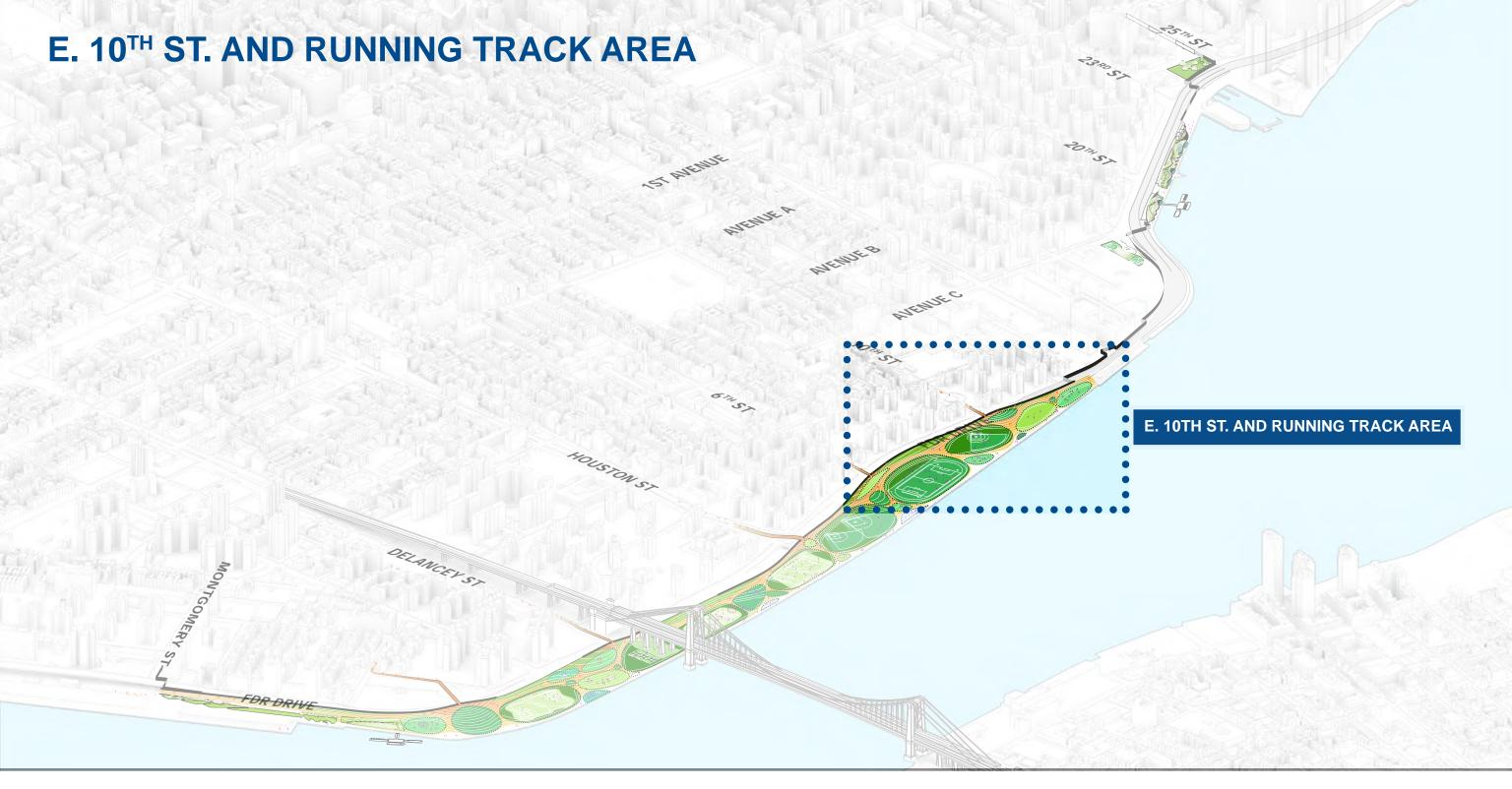


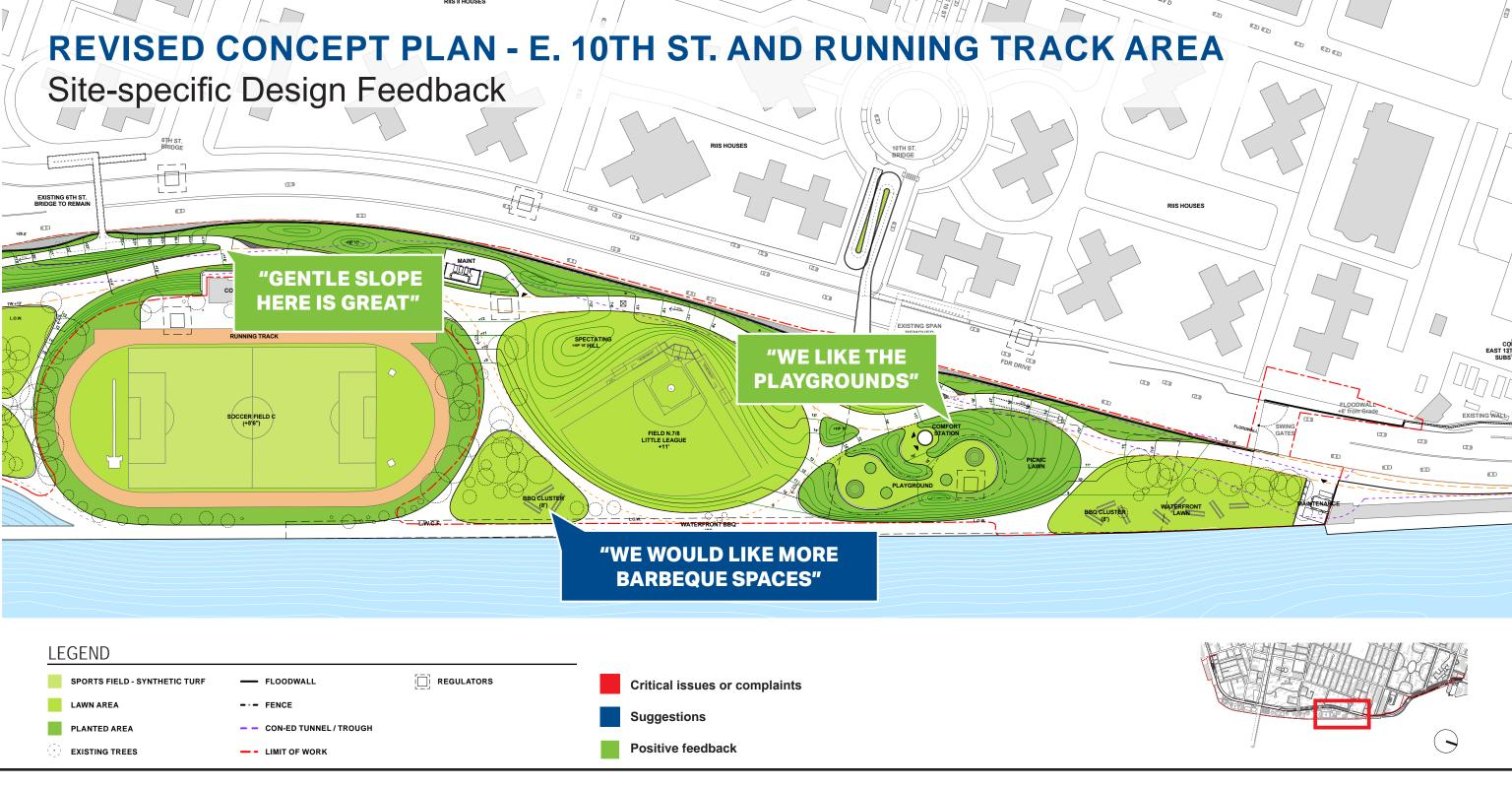












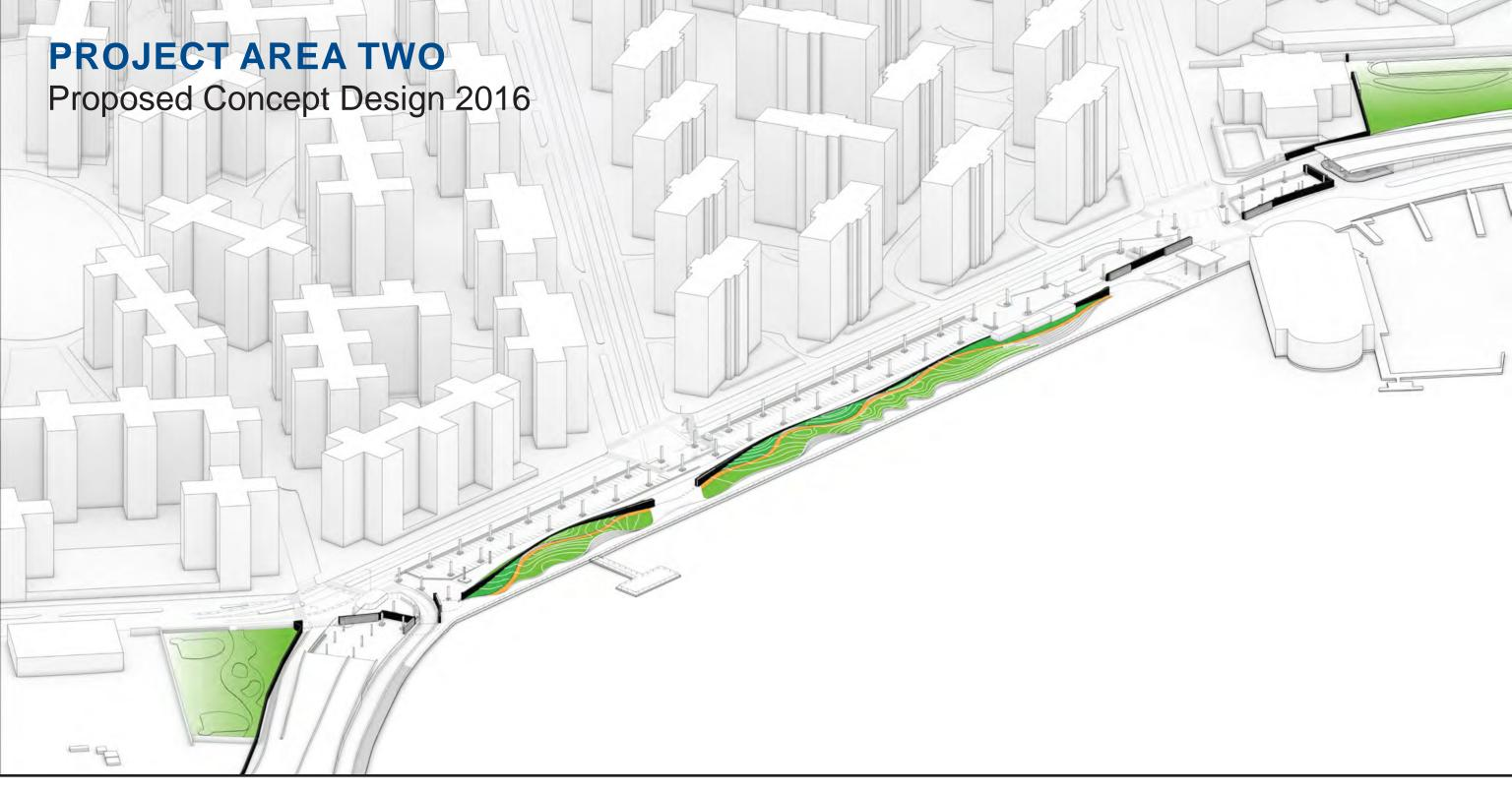


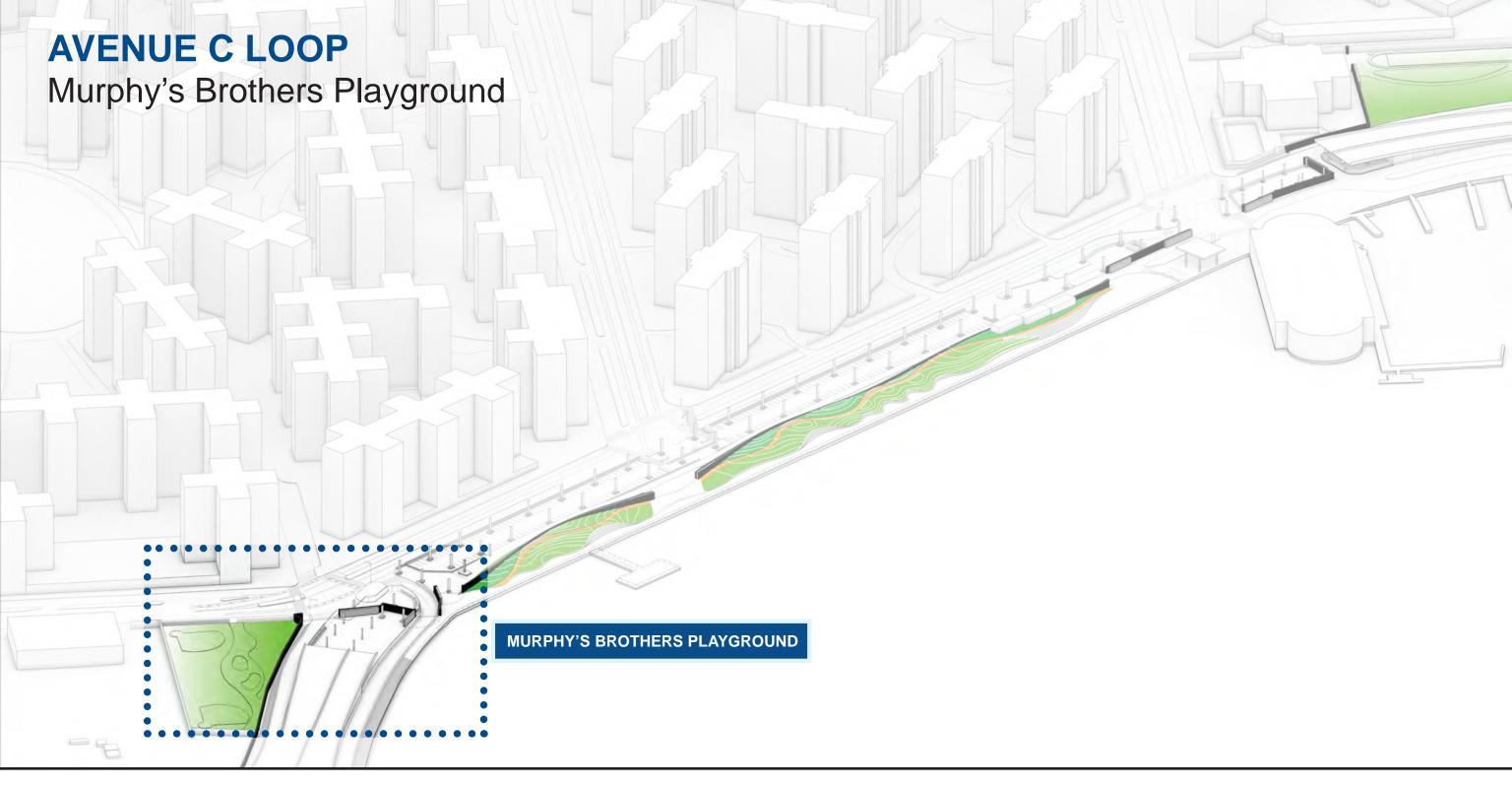






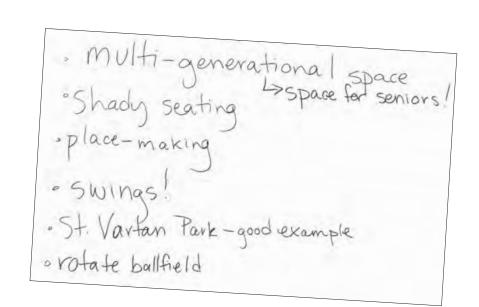






MURPHY BROTHERS PLAYGROUND

First Public Input Session - November 14th, 2016



Programming suggestions:



Area

Comfort

Station



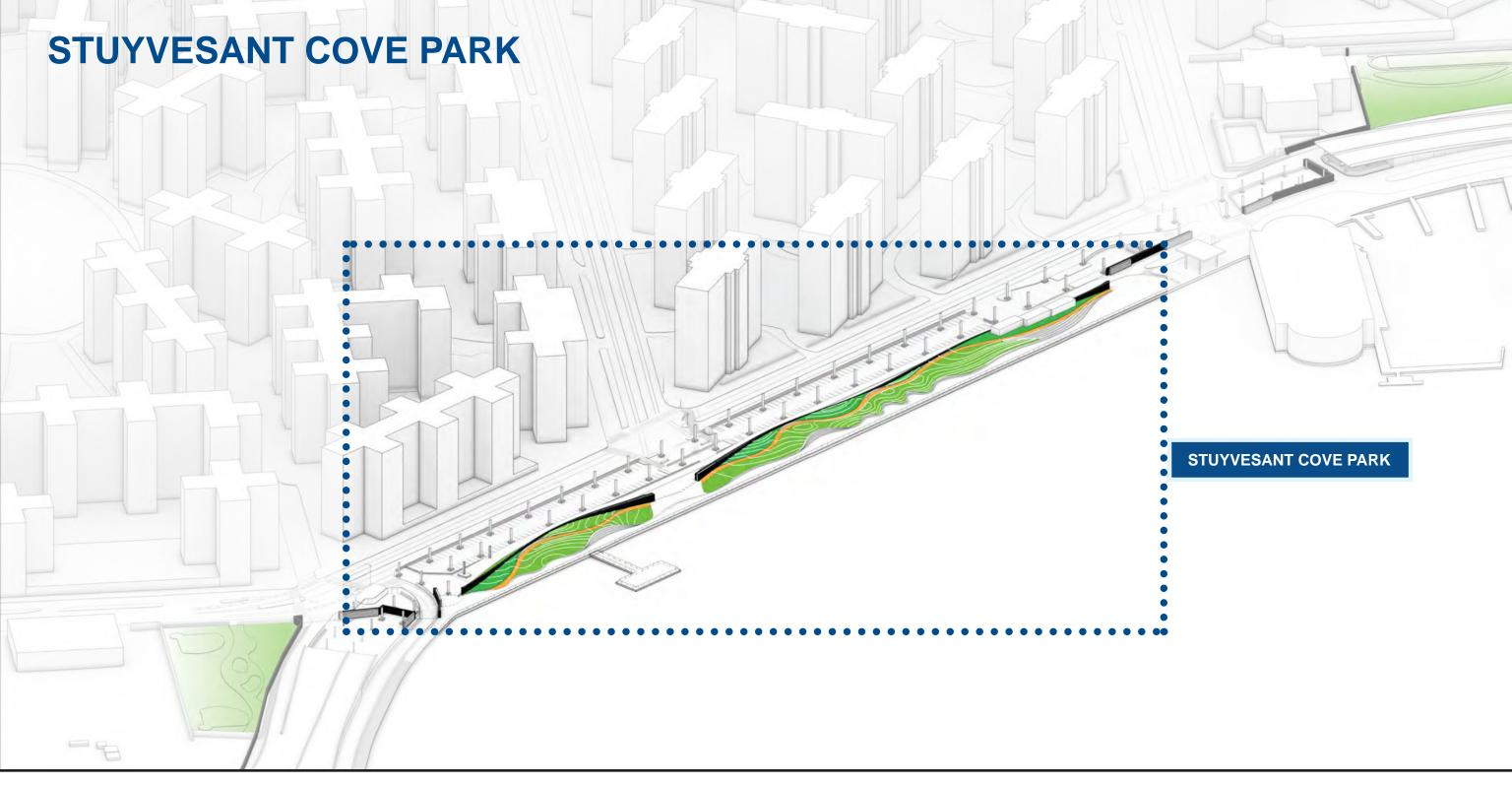


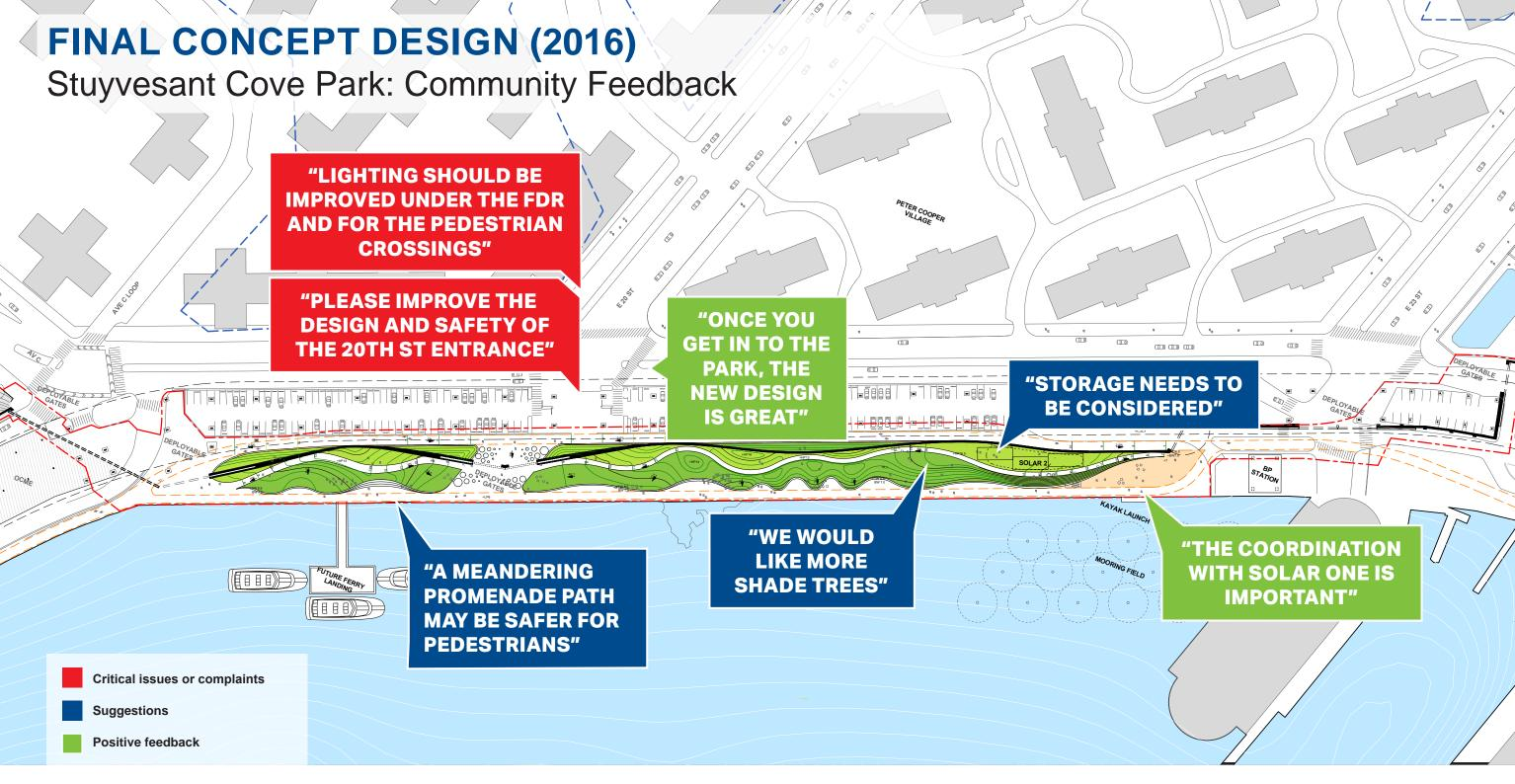




"PLEASE CREATE

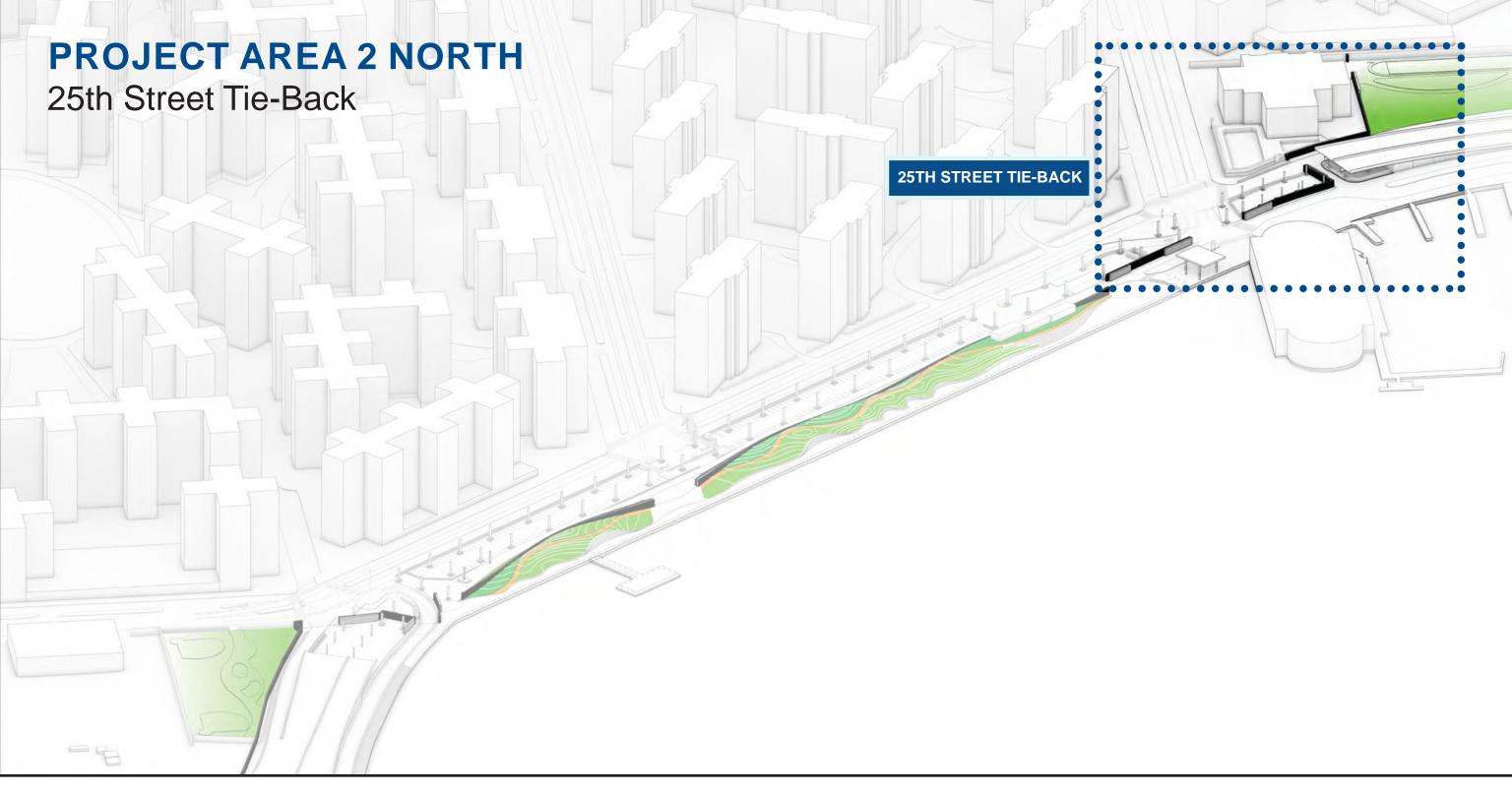










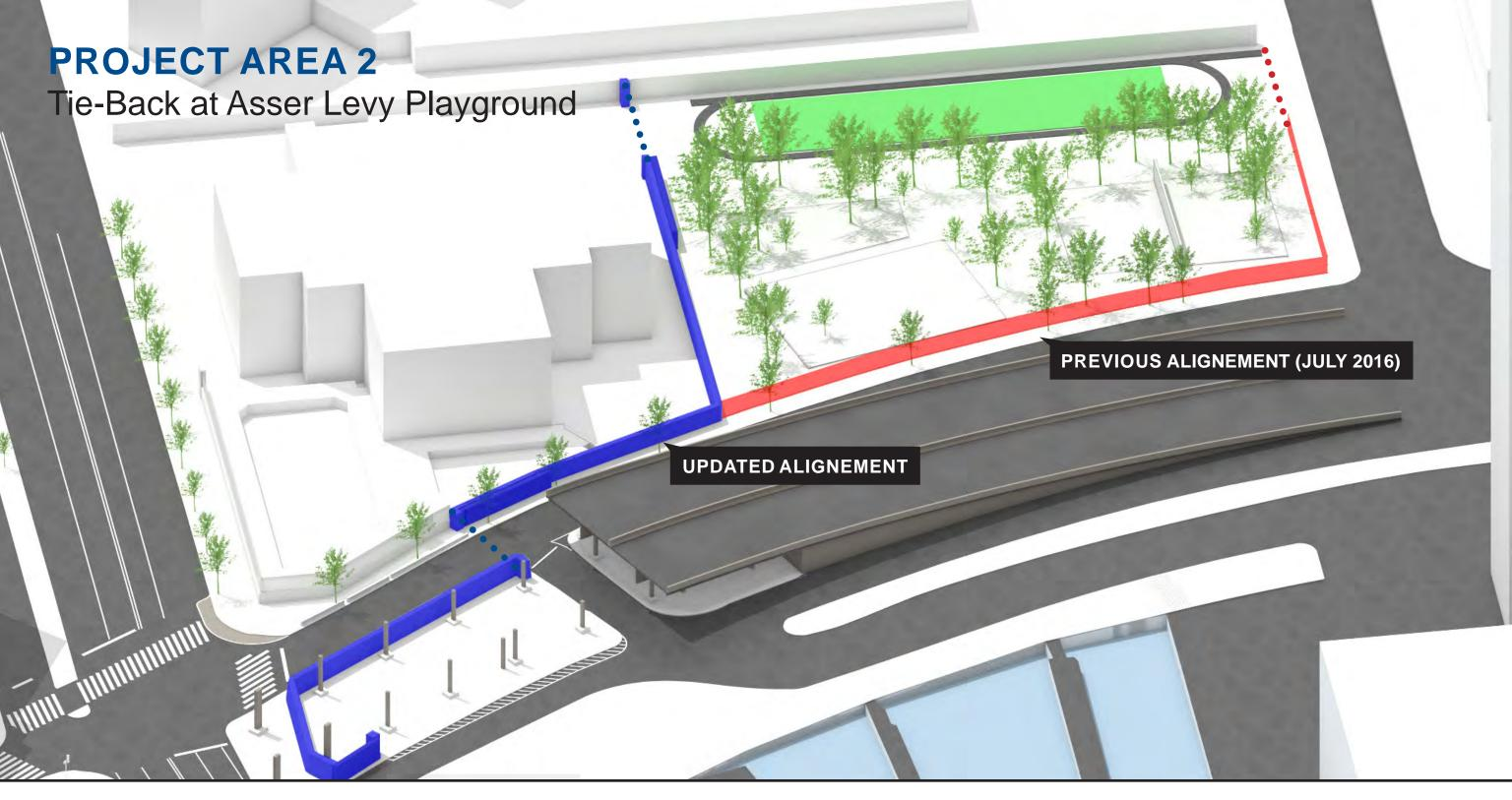






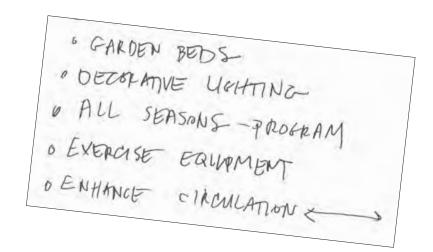







ASSER LEVY PLAYGROUND

First Public Input Session - November 14th, 2016



Programming suggestions:





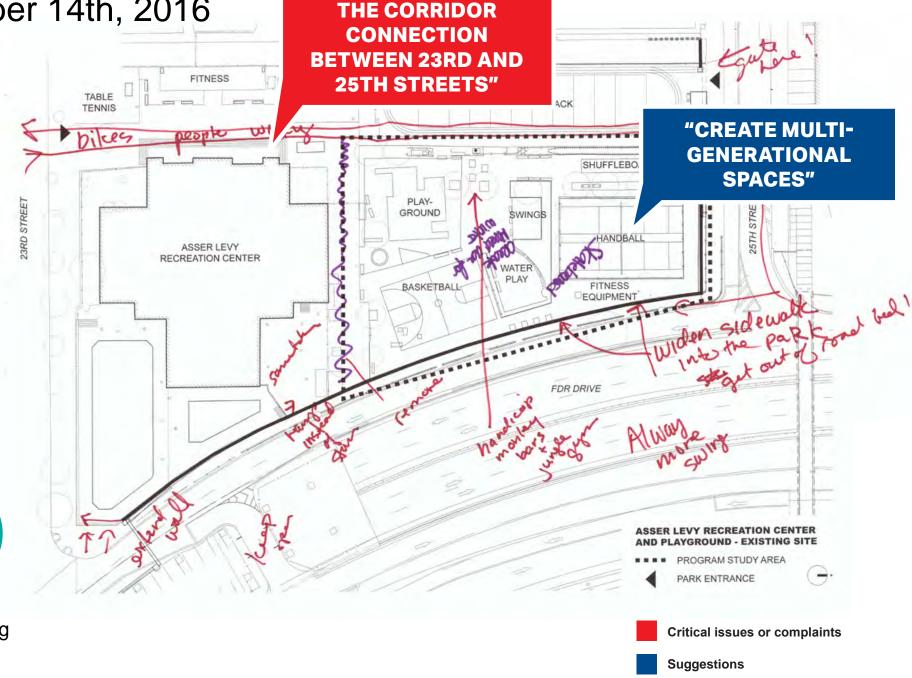
Accessible **Features**



Water Play



Senior **Programming**



"MAINTAIN



EAST SIDE COASTAL RESILIENCY CB3/CB6 JOINT WATERFRONT TASK FORCE January 31st, 2017

- 1. Project Status
- 2. Design Update
- 3. Next Steps

ESCR NEXT STEPS

Project Progress



WE ARE HERE

•

Concept Design

Concept Revision

Preliminary Design

Final Design

- -Plan Refinement
- -Detailed Planting Strategy
- -Materiality, Paving, and Furnishing
- -Design of Park Amenities
- -Detailed Park Design
- -Detailed Wall and Tie-Back Design
- -Detailed Bridge Design
- -Detailed M+O Strategy
- -Construction Sequencing

COMMUNITY ENGAGEMENT

Look Ahead

Asser Levy and Murphy Brothers Playgrounds Public Input

February 16th 2017, 6:30PM

VA Medical Center: 423 East 23rd Street - ATRIUM (East of 1st Avenue)

Community Board Meeting(s) – Related to PDC Design Review

Late-Winter/Early-Spring (Date/Time/Location, TBD)

CB3/CB6 Waterfront Task Force Meeting

Spring 2017 (Date/Time/Location, TBD)

Ongoing Stakeholder Outreach/Meetings

Winter/Spring 2017 (Date/Time/Location, TBD)

Action Plan Amendment hearing

Date/Time/Location, TBD

EIS Hearing/ ULURP

Date/Time/Location, TBD



HOW WILL COMMUNITY ENGAGEMENT BE DIFFERENT IN 2017?

New Phase of The Project Means New Phase of Community Engagement!

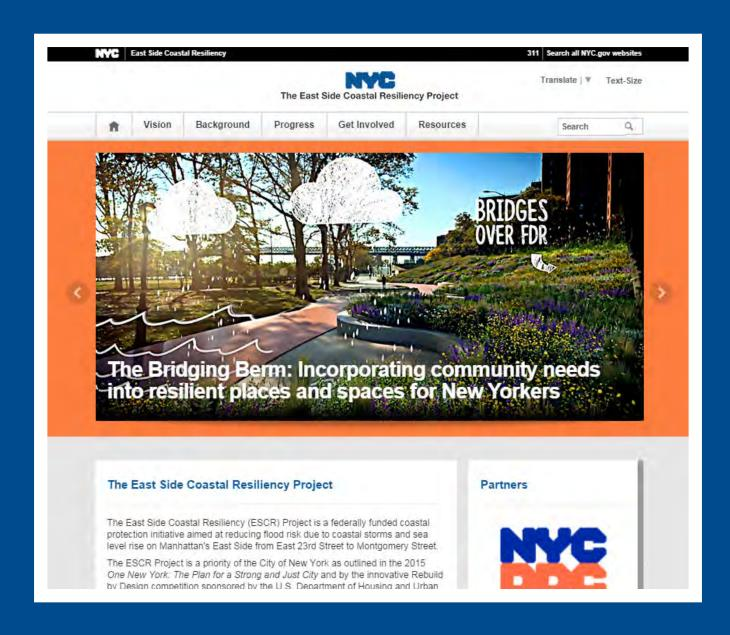
Feedback From 2016 Workshops

- Good comprehensive overview with a lot of information, but...
- The presentations were very long
- Limited interactivity for residents
- Engagement of additional stakeholders and Park users is needed

Ideas For 2017 Workshops

- Shorter general presentations, focused on updates
- Break into Focus Groups by local geographic area
- Science Fair-style tables with focused discussions on different topics of interest (flood protection, walls, park landscape, playgrounds, etc.)
- Other ideas?





Visit Us! www.nyc.gov/escr

E-Mail: nycresiliency@cityhall.nyc.gov Twitter: @NYClimate